WEST SUSSEX COUNTY COUNCIL

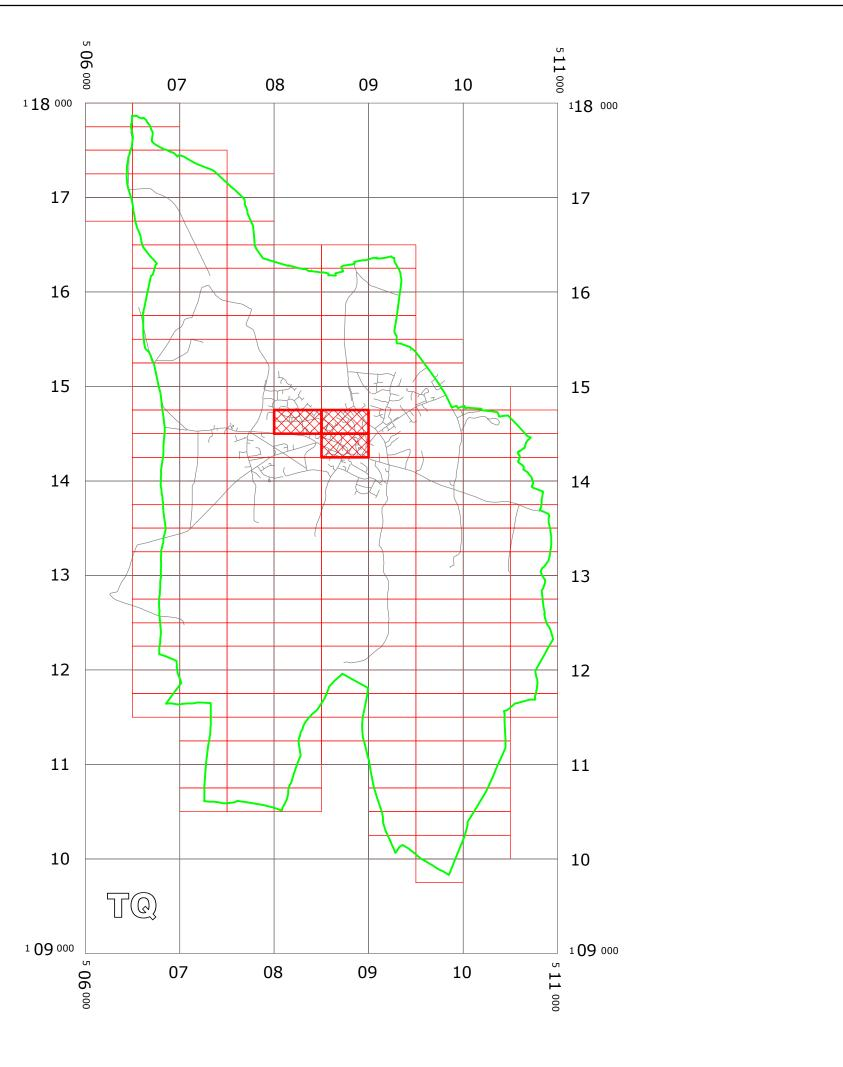
((HORSHAM DISTRICT) (PARKING PLACES AND TRAFFIC REGULATION)

(CONSOLIDATION NO. 2) ORDER 2006)

(SPIERBRIDGE ROAD & NORTH STREET AMENDMENT) ORDER 2014



# STORRINGTON AND SULLINGTON: LOCATION OF WAITING RESTRICTIONS







West Sussex County Council Communities & Infrastructure The Grange Tower Street Chichester West Sussex WEST SUSSEX COUNTY COUNCIL

((HORSHAM DISTRICT) (PARKING PLACES AND TRAFFIC REGULATION) (CONSOLIDATION No. 2) ORDER 2006)

(SPIERBRIDGE ROAD & NORTH STREET AMENDMENT)ORDER 2014

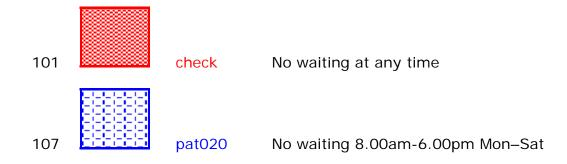
LOCATION OF WAITING RESTRICTIONS

SCALE: 1:40,000 DATE: 20/10/2014

#### **Key for Waiting Restrictions**

All areas over which the provision of the orders apply are defined by the shaded areas as shown on the following plans plus a contiguous area not indicated on the plans of verge and/or footway between the carriageway edge and the highway boundary. The plans in this schedule are based upon grid references of the Ordnance Survey National Grid defined by the OSGB 36 triangulation.

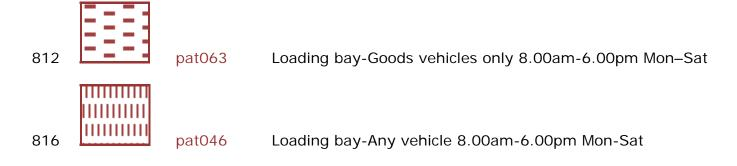
## Prohibition of waiting at any time



## Free Limited Waiting



#### **Specified Vehicles**



## Clearways



#### WEST SUSSEX COUNTY COUNCIL ((HORSHAM DISTRICT) (PARKING PLACES AND TRAFFIC REGULATION) (CONSOLIDATION NO. 2) ORDER 2006) (SPIERBRIDGE ROAD & NORTH STREET AMENDMENT) ORDER 2014

West Sussex County Council in exercise of their powers under Sections 1 (1) 2 (1) and (2), 4 (2), 45, 46, 49 and 53 and Part IV of Schedule 9 of the Road Traffic Regulation Act 1984 "the Act" as amended and of all other enabling powers and after consultation with the chief officer of police in accordance with Part III of Schedule 9 to the Act hereby make the following Order:-

- 1. This Order shall come into operation on the 20<sup>th</sup> day of October 2014 and may be cited as "West Sussex County Council ((Horsham District) (Parking Places and Traffic Regulation) (Consolidation No. 2) Order 2006) (Spierbridge Raod & North Street Amendment) Order 2014."
- 2. The "West Sussex County Council (Horsham District) (Parking Places and Traffic Regulation) (Consolidation No.2) Order 2006" is hereby amended by the insertion into it of the plan attached in the Frist Schedule to this Order, the deletion from it of the plans specified in the Second Schedule to this Order and the substitution of the plans attached in the Third Schedule to this Order.

**FIRST SCHEDULE** Plan to be inserted (as attached)

TQ0814NWS (Issue No. 1)

SECOND SCHEDULE Plan numbers to be revoked

TO0814NES (Issue No. 3) TQ0814SEN (Issue No. 6)

> THIRD SCHEDULE Plans to be substituted (as attached)

TQ0814NES (Issue No. 4) TQ0814SEN (Issue No. 7)

The COMMON SEAL of WEST SUSSEX COUNTY COUNCIL was hereto affixed

the FOURTEENTH

day of october 2014

in the presence of

(L.S.)

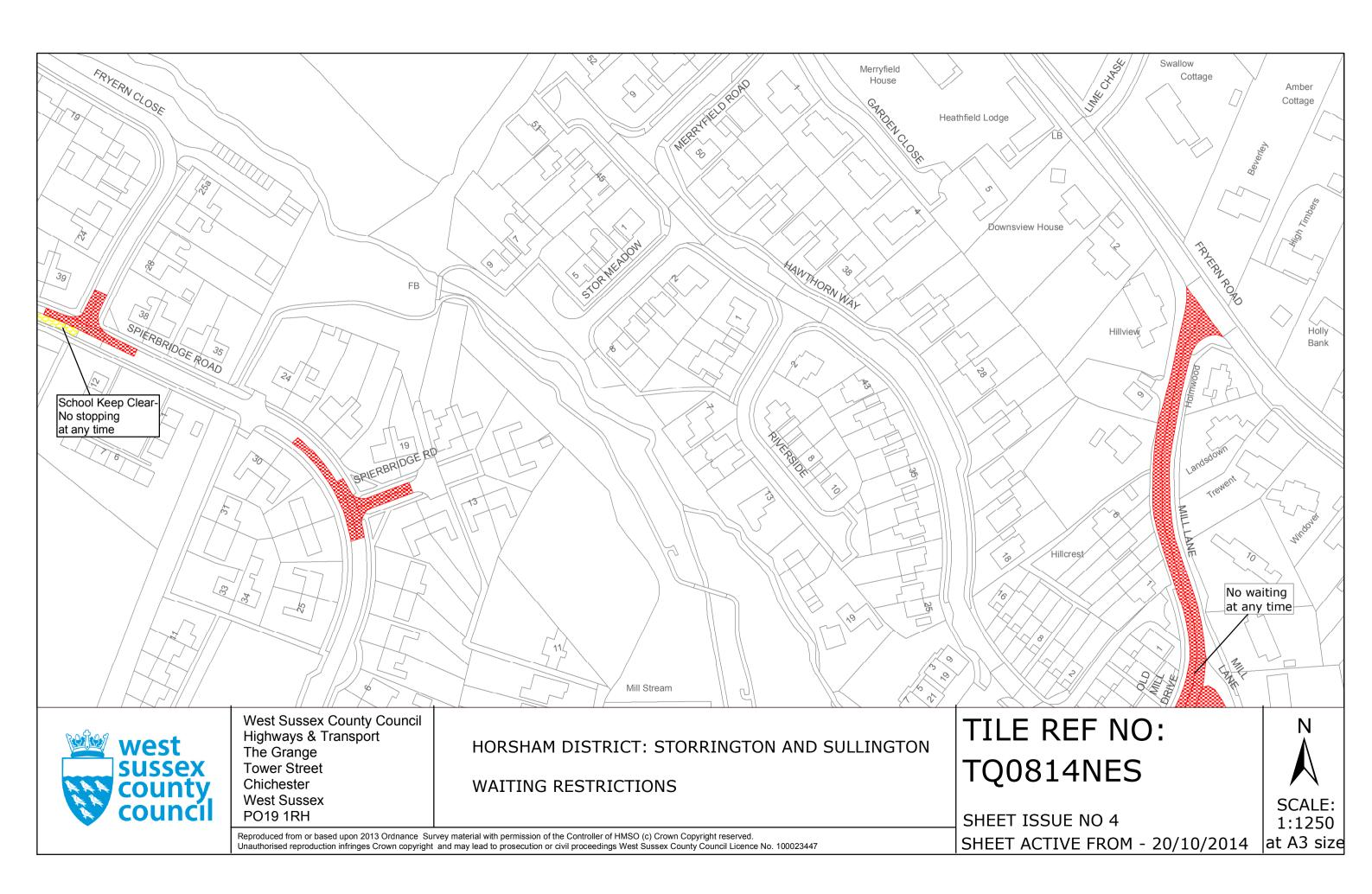
Authorised Signatory

I HEREBY CERTIFY THIS TO BE A TRUE COPY OF THE ORIGINAL DOCUMENT

Authorised Officer

WEST SUSSEX COUNTY COUNCIL

04 AS DELEGATED AUTHORITY







West Sussex County Council Highways & Transport The Grange Tower Street Chichester West Sussex PO19 1RH

HORSHAM DISTRICT: STORRINGTON AND SULLINGTON WAITING RESTRICTIONS

SHEET ISSUE NO 1 SHEET ACTIVE FROM - 20/10/2014

**TQ0814NWS** 

SCALE: 1:1250 at A3 size

Reproduced from or based upon 2013 Ordnance Survey material with permission of the Controller of HMSO (c) Crown Copyright reserved.

Unauthorised reproduction infringes Crown copyright and may lead to prosecution or civil proceedings West Sussex County Council Licence No. 100023447

